LANZ ACTIVE

GLOBO ALPIN

Summer Active 2019



From Misurina to the Three Peaks "On the tracks of the war in the Dolomites"

A walking tour next to the Three Peaks is always an unforgettable experience. The contrast between the soft south-side and the bleak north with the steep walls is as characteristic for these mountains as the long and spectacular history around the First World War.

We start our tour on a less used trail and reach through the pasture Rimbianco the Three Peaks. On the "long pasture" we enjoy the marvellous view on the northwalls of the Three Peaks.



Difference in altitude: ca. 700 m ca. 4 hours

Equipment: Hiking shoes, rucksack with something to drink

and eat, raincoat and warm clothes



Meeting point: Busstation of Dobbiaco (in front of the supermarket Despar) or alternatively at the

Starting point hiking tour: Lago Antorno, bus stop

Difficulty:

^{*} Using shuttlebus (bus ticket not included)

View of Dobbiaco: The Ratsberger meadows


We commence from Santa Maria, a small place of pilgrimage located above Dobbiaco. The objective for going to the Ratsberger Mountain meadows is to present us with wonderful views of Dobbiaco, Landro and the Dolomites. On the Ratsberg Mountain meadows a variety of wild flowers can be admired.



Difference in altitude: ca. 500 m ca. 3 hours

Equipment: Hiking shoes, rucksack with something to drink

and eat, raincoat and warm clothes




Meeting point: Busstation of Dobbiaco (in front of the supermarket Despar)

^{*} Using public transports (bus ticket not included)

Bonner hut at the bottom of the Pfannhorn

At the bottom of the Pfannerhorn there is the Bonner hut, which was renovated some years ago. From there you have a marvellous view. We start our tour in Kandellen and walk to the "mountain-pasture" Bergalm and continue to the Bonner hut, where we make a lunchbreak.



Difference in altitude: ca. 750 m ca. 5 hours

Equipment: Hiking shoes, rucksack with something to drink

and eat, raincoat and warm clothes

Difficulty:

Meeting point: Globo Alpin, train station of Dobbiaco

"Experience the farmlife"

We visit a farm in Prags, the Lechnerhof, where they show us how they produce cheese respectively.

It's exciting and interesting to see how this work is done, to feed the cows and the goats.

Afterwards we get to sample their homemade produce.

After visiting the farm we go for a short walk in the surrounding area.



Difference in altitude:ca. 200 mFarm visit:ca. 1 hoursHiking time:ca. 2 hours

Equipment: Hiking shoes, rucksack with something to drink

and eat, raincoat and warm clothes $% \left(1\right) =\left(1\right) \left(1$

Guiding and tasting: 5 € (Children up to 12 years free)



Difficulty:

Familiy tour

Meeting point: Busstation of Dobbiaco (in front of the supermarket Despar) or alternatively at the **Starting point hiking tour**: Lechnerhof, Braies

^{*} Using public transports (bus ticket not included)

Around the Three Peaks "In the shadow of big alpinists"

A walking tour next to the Three Peaks is always an unforgettable experience. The contrast between the soft south-side and the bleak north with the steep walls is as characteristic for these mountains as the long and spectacular alpine history around the First World War.

The classical walking tour starts from the Auronzo-hut and goes to the Lavaredo-hut, the Three-Peak's hut and "long pasture". The tour is easy because we start already on an altitude of 2320m.



Difference in altitude: ca. 400 m ca. 3-4 hours

Equipment: Hiking shoes, rucksack with something to drink

and eat, raincoat and warm clothes



Difficulty:

Meeting point: Busstation of Dobbiaco (in front of the supermarket Despar) or alternatively at the **Starting point hiking tour:** Rifugio Auronzo, bus stop

^{*} Using Shuttlebus (bus ticket not included)

From Lake Braies via the Rossalm to Ponticello

Lake Braies situated amidst this wonderful mountain world really is a magical place. Embedded with fascinating scenery this mountain lake with its beautiful colours is definitely worth a visit.

From Lake Braies we ascend up above the Nabige Loch to the Rossalm. At this beautifully situated and magnificent alpine hut we stop for a lunch break before descending to Ponticello.

Because the start and the termination of the hike are not from the same point, we have to make use of the Prags valley public transport facilities.



Difference in altitude: ca. 800 m ca. 5 hours

Equipment: Hiking shoes, rucksack with something to drink

and eat, raincoat and warm clothes



Difficulty:

Meeting point: Busstation of Dobbiaco (in front of the supermarket Despar) or alternatively at the **Starting point hiking tour:** Hotel Lago di Braies, bus stop

^{*} Using public transports (bus ticket not included)

"Water - The source of life" along the Rienz river: Drei Zinnen / Rienztal valley

Travelling by bus we reach our starting point, the Auronzohütte hut at 2320m. From there we first walk gently over the Forcella Lavaredo to the Drei Zinnen hut. Gaining a top view on the north walls of the famous "Drei Zinnen" mountains we keep walking to the Rienzboden, where the "Schwarze Rienz" (Black Rienz river) rises. Descending on a steep and long way trough the Rienztal valley we follow the course of the Rienz river from its source at the bottom of the Drei Zinnen until we reach Landro.



Difference in altitude, ascent: ca. 100 m **Difference in altitude, descent:** ca. 900 m **Hiking time:** ca. 5 hours

Equipment: Hiking shoes, rucksack with something to drink

and eat, raincoat and warm clothes

Difficulty:


Meeting point: Busstation of Dobbiaco (in front of the supermarket Despar)

^{*} Using public transports (bus ticket not included)

From the Pragser Wildsee to the Kühwiesenkopf 2140m

Our starting point is the famous Pragser Wildsee lake located at 1494m height and wonderfully embedded in the Dolomites of Prags. At the beginning we gain altitude walking smoothly upwards on the forest road, later on the path gets steeper and after reaching the forest line we already enjoy a fantastic view on the Seekofel.

From there the Kühwiesenkopf peak is not far anymore! On the top we enjoy a deserving break and a wide view on the Dolomites of Prags, the Main chain of the Alps and the Pustertal valley.



Difference in altitude: ca. 700 m **Hiking time:** ca. 4-5 hours

Equipment: Hiking shoes, rucksack with something to drink

and eat, raincoat and warm clothes



Difficulty:

Meeting point: Busstation of Dobbiaco (in front of the supermarket Despar) or alternatively at the **Starting point hiking tour:** Hotel Lago di Braies, bus stop

^{*} Using public transports (bus ticket not included)

<u>Prato Piazza - Strudelkopf</u> "On the tracks of the war in the Dolomites"

Prato Piazza was part of the Austrian front line in the First World War. During the hike, we encounter a ruin of an Austrian base camp as well as the remains of trenches and a ropeway for equipment transportation.

Marvellous walking tour on the 2000 m high plateau in the middle of the Dolomites of Prags.

The tour is easy and very interesting also for children. We walk to the near peak "Strudelkopf", 2300m, from where we enjoy the beautiful view.



Difference in altitude: ca. 350 m **Hiking time:** ca. 3-4 hours

Equipment: Hiking shoes, rucksack with something to drink

and eat, raincoat and warm clothes



Difficulty:

Meeting point: Busstation of Dobbiaco (in front of the supermarket Despar) or alternatively at the **Starting point hiking tour:** Prato Piazza, bus stop

^{*} Using public transports (bus ticket not included)

From "Stiergarten" to the Nemes hut

The new cableway takes us from Signaue in Sesto to the "Stiergarten" (the bulls' garden), where the bulls of this area once spent their summers. Today, the farmers of the surroundings do not breed bulls anymore; in summer, however, the farmers of Sesto send their calves, horses and sheep up to the wide alpine pastures.

From this high plateau, we enjoy a wonderful view of the Dolomites of Sesto. We start hiking slightly downhill to the Klammbach hut and then over the alpine path over a smooth uphill and downhill stretch, offering a stunning view of the Three Peaks proceeding to the Nemes hut, where we stop for a good lunch.

In the afternoon, we then head back to the Passo Monte Croce from where we use the public bus service back to our starting point.



Difference in altitude, ascent: ca. 200 m **Difference in altitude, descent:** ca. 500 m **Hiking time:** ca. 4 hours

Equipment: Hiking shoes, rucksack with something to drink

and eat, raincoat and warm clothes

Difficulty:

Meeting point: Busstation of Dobbiaco (in front of the supermarket Despar) or alternatively at the **Starting point hiking tour**: Baita Pollaio, Sesto, valley-station


^{*} Using cable car (One-way adults 14,00 €, One-way Juniors 8,80 €)

^{*} Using public transports (bus and cable car ticket not included)

From the Gotres valley to forcella Lerosa and Ra Stua hut

Our destination point of this hiking tour is the nature park "Dolomiti d'Ampezzo", which is part of the municipality Cortina, with the Tofane peaks, the mountain massifs of Fanes, Col Becchei, Croda Rossa d'Ampezzo and Cristallo.

We take the ascent from the passo Cimabanche over the Gotres valley to the Forcella Lerosa, from where we get a stunning view of the south face of the Croda Rossa d'Ampezzo. On the wonderful mountain meadows of the Forcella Lerosa, most probably, we will spot some marmots and hear their whistling echoing over the alpine pastures and, if we are lucky, we will discover some chamois and deer's traces. Those animals are particularly shy and therefore rarely to be seen during the day. However, who knows, we might be lucky.... From the saddle, we take the descent to the Ra Stua hut, where we enjoy a good lunch. Afterwards, we take a shuttle Taxi til Fiames, from where we take the bus back to Dobbiaco.



Difference in altitude: ca. 500 m ca. 4 hours

Equipment: Hiking shoes, rucksack with something to drink

and eat, raincoat and warm clothes

Difficulty:

Meeting point: Busstation of Dobbiaco (in front of the supermarket Despar) or alternatively at the **Starting point hiking tour:** Passo Cimabanche, bus stop

^{*} Using public transports (bus ticket not included) and shuttle taxi (6€)

<u>The Carnic Ridge – from Helm to the refuge</u> <u>Sillianerhütte</u>

The starting point of our hiking tour is the Western edge of the Carnic Ridge. For this tour we take the cable car in Vierschach up to 2000m height. From the top we walk along pleasant paths moderately sloping up and along the Carnic High Alpine Trails until reaching the refuge Sillianer Hütte. On the way back it is possible to climb on the Helm peak from where we get a wonderful view of the Sexten Dolomites.



Difference in altitude: ca. 400 – 500 m ca. 4 hours

Equipment: Hiking shoes, rucksack with something to drink

and eat, raincoat and warm clothes



Difficulty:

Meeting point: Globo Alpin, train station of Dobbiaco or alternatively at the **Starting point hiking tour:** Versciaco, Monte Elmo, valley-station

^{*} Using cable car (Round-trip adults 19,00 €, Round-trip Juniors 12,00 €)

^{*} Using public transports (bus and cable car ticket not included)

"Mythologies of the Dolomites" Through the Knappenfuß Valley to the Plätzwiese - descent to Braies

The princess of the marmots. In an old cave at the bottom of the mountain Hohe Gaisl once lived an old Anguna. She war always alone there, only the marmots, who lived in the cracks of the mountain, were her friends.

The breathtaking view on the Hohe Gaisl has already fascinated our ancestors and inspired hundreds of legends such as "The princess of the marmots." We start our tour in the Höhlenstein-Valley and reach through the Knappenfuss-Valley the Plätzwiese. The ascent starts in the wood and reaches after some serpentines the Plätzwiese. After a lunch break at Prato Piazza we descend to Ponticello / Valley of Braies.



Difference in altitude: ca. 500 m ca. 4 hours

Equipment: Hiking shoes, rucksack with something to drink

and eat, raincoat and warm clothes

Difficulty:

Meeting point: Busstation of Dobbiaco (in front of the supermarket Despar) * Using public transports (bus ticket not included)

On remote paths - Silvesteralm and Steinbergalm

The lesser used paths are sometimes the most beautiful. Therefore we start at the Schönegger Säge and walk to Silvesteralm and Steinbergalm. On hunter's paths we continue to the Hühnerspiel, from where we descend to the starting point.



Difference in altitude: ca. 600 m **Hiking time:** ca. 4-5 hours

Equipment: Hiking shoes, rucksack with something to drink

and eat, raincoat and warm clothes

Difficulty:

Meeting point: Globo Alpin, train station of Dobbiaco

^{*} Using shuttlebus (5€ per person)